#### BOARD OF LAND COMMISSIONERS MEETING: AGENDA September 18, 2023, at 9:00 a.m. State Capitol, Room 317, Helena, MT

#### **ACTION ITEMS**

0923-1 Oil & Gas Lease Sale 8/31/23 – 09/06/23 Approved 5-0

Benefits: Common Schools

Location: Blaine, Richland, Stillwater, Toole, and Treasure Counties

0923-2 Cabin & Home Sites – Set Minimum Bid for Sale Approved 5-0

Benefits: Montana State University

Location: Missoula County

0923-3 Land Banking - Preliminary Approval for Sale Approved 5-0

Benefits: Common Schools Location: Yellowstone County

0923-4 Land Use License Approved 5-0

Benefits: Public Land Trust (Navigable River)

Location: Big Horn County

0923-5 Easements Approved 5-0

Benefits: Common Schools and Public Land Trust (Navigable River)

Location: Missoula and Flathead Counties

#### **PUBLIC COMMENT**

OIL & GAS LEASE SALE

#### 0923-1 Oil and Gas Lease Sale 8/31/23 - 9/6/23

Location: Blaine, Richland, Stillwater, Toole, and Treasure Counties

**Trust Benefits: Common Schools** 

Trust Revenue: \$44,440.00

#### **Item Summary**

The Department of Natural Resources and Conservation (DNRC) held an online oil and gas lease sale that started on August 31, 2023, and closed on September 6, 2023, through an online auction company, EnergyNet. A total of six tracts were offered for lease. Six tracts were leased for a total of \$44,440.00. The six tracts that were sold covered a total of 3,280.00 acres. The average bid per acre was \$13.55.

The high competitive bid for the September 6, 2023 sale was \$46.00 per acre and the largest total bid was \$29,440.00 for Tract 3 in Richland County.

#### **DNRC Recommendation**

The director requests Land Board approval to issue the leases from the September 6, 2023, oil and gas lease sale.

## State of Montana Oil & Gas Lease Sale - September 6, 2023 Lease Sale Results

The following described lands were offered for oil and gas leasing through an online bidding service, EnergyNet, beginning August 31, 2023 and closed on September 6, 2023.

Tract Stipulations	Twp Rng	Sec Description	Acres	Bid/Acre	Total Bid	Lessee
Blaine						
1 1, 2, 3, 4, 5, 6, 8	35.N 19.E	36 ALL	640.00	\$4.00	\$2,560.00	CABRIN EXPLORATION, INC.
2 1, 2, 3, 4, 5, 6, 8, 10	35.N 20.E	16 ALL	640.00	\$11.00	\$7,040.00	LAO LAND SERVICES, LLC
Richland						
3 1, 2, 3, 4, 5, 6, 7, 11	24.N 52.E	16 ALL	640.00	\$46.00	\$29,440.00	WHITE ROCK ENERGY LLC
Stillwater						
4 1, 2, 3, 4, 5, 6, 7	5.S 17.E	36 W2, W2NE4	* 400.00	\$1.50	\$600.00	SWITCHBACK RANCH, LLC
Toole						
5 1, 2, 3, 4, 5, 6	35.N 1.E	35 W2E2, E2NW4, SE4SE NE4SW4	320.00	\$12.00	\$3,840.00	CABRIN EXPLORATION, INC.
Treasure						
6 1, 2, 3, 4, 5, 6, 7, 9	8.N 36.E	16 ALL	640.00	\$1.50	\$960.00	WINDWALKER LAND SERVICES, INC.

<sup>\*</sup> Part or all of tract is not state-owned surface

### **Summary by Lessor**

	Total Acres	<b>Total Tracts</b>
Dept. of Natural Resources and Conservation	3,280.00	6

### Oil and Gas Lease Sale Summary

Total Tracts	6
Total Acres	3,280.00
Total Bid Revenue	\$44,440.00
Average Bid Per Acre	\$13.55

## State of Montana Oil & Gas Lease Sale - September 6, 2023 Stipulations

- 1 Lessee shall notify and obtain approval from the Department's Trust Land Management Division (TLMD) prior to constructing well pads, roads, power lines, and related facilities that may require surface disturbance on the tract. Lessee shall comply with any mitigation measures stipulated in TLMD's approval.
- 2 Prior to the drilling of any well on or into the lease premises, lessee shall send one copy of the well prognosis, including Form 22 "Application for Permit" to the Department's Trust Land Management Division (TLMD). After a well is drilled and completed, lessee shall send one copy of all logs run, Form 4A "Completion Report", and geologic report to TLMD. A copy of Form 2 "Sundry Notice and Report of Wells" or other appropriate Board of Oil and Gas Conservation form shall be sent to TLMD whenever any subsequent change in well status or operator is intended or has occurred. Lessee shall also notify and obtain approval from the TLMD prior to plugging a well on the lease premises.

Issuance of this lease in no way commits the Land Board to approval of coal bed methane production on this lease. Any coal bed methane extraction wells would require subsequent review and approval by the board.

- 3 The TLMD will complete an initial review for cultural resources and, where applicable, paleontological resources of the area intended for disturbance and may require a resources inventory. Based on the results of the inventory, the TLMD may restrict surface activity for the purpose of protecting significant resources located on the lease premises.
- 4 The lessee shall be responsible for controlling any noxious weeds introduced by lessee's activity on State-owned land and shall prevent or eradicate the spread of those noxious weeds onto land adjoining the lease premises. The lessee's methods of control shall be reviewed and approved by the Department's Unit Office that has jurisdiction for that locale.
- 5 The definitions of "oil" and "gas" provided in 82-1-111, MCA, do not apply to this lease for royalty calculation purposes.
- 6 If the State does not own the surface, the lessee must contact the owner of the surface in writing at least 30 days prior to any surface activity. A copy of the correspondence shall be sent to TLMD.
- 7 Due to unstable soil conditions on this tract and/or topography that is rough and/or steep, surface use may be restricted or denied. Seismic activity may be restricted to poltershots.
- 8 This lease is located within designated sage grouse general habitat. Proposed activities are subject to, and shall comply with, all provisions, stipulations and mitigation requirements of the Montana Sage Grouse Habitat Conservation Strategy, as implemented by Governor's Executive Orders 10-2014, 12-2015, and amendments thereto. Contact the TLMD prior to preparing a project proposal.
- 9 This lease is located within designated sage grouse core habitat. Proposed activities are subject to, and shall comply with, all provisions, stipulations and mitigation requirements of the Montana Sage Grouse Habitat Conservation Strategy, as implemented by Governor's Executive Orders 10-2014, 12-2015, and amendments thereto. Contact the TLMD prior to preparing a project proposal.
- 10 This tract has (an) existing well(s) and related facilities. The lessee has 45 days from the effective date of this lease to determine whether or not to assume responsibility from the former lessee for the well(s) and any existing facilities. The lessee may not enter the well(s) until a change of operator has been filed with, and approved by, the Board of Oil and Gas Conservation. If a change of operator is accepted, the(se) well(s) must be returned to commercial production or plugged and the well site(s) reclaimed within 18 months from the effective date of this lease.
- 11 If whooping cranes are observed on-site, construction and/or maintenance activities shall be suspended until birds leave the area.

# CABIN & HOME SITES Set Minimum Bid for Sale

0923-2 Cabin and Home Sites: Set Minimum Bid for Sale

**Location:** Missoula County

**Trust Benefits:** Montana State University

**Trust Revenue:** \$267,000

#### **Item Summary**

The Department of Natural Resources and Conservation (DNRC) is requesting to set the minimum bid for four (4) cabin sites nominated for sale in Missoula County. These sales were nominated by the lessees in conjunction with the 2022-2023 Cabin and Home Site Sale Program.

Sale No.	Acres	Legal Description	Nominator	Trust
2044	1.396 <u>+</u>	LOT 41 SEELEY LAKE DEVELOPMET COS 6161, Section 4, T16N-R15W	Daniel Carnine	Montana State University
2045	1.31 <u>+</u>	LOT 34 SEELEY LAKE DEVELOPMET COS 6161, Section 4, T16N-R15W	Joseph & Melissa Flesch	Montana State University
2047	1.387 <u>+</u>	LOT 16 SEELEY LAKE DEVELOPMET COS 6161, Section 4, T16N-R15W	Levi & Ashlee Shypkowski	Montana State University
2048	1.704 <u>+</u>	LOT 11 SEELEY LAKE DEVELOPMET COS 6161, Section 4, T16N-R15W	George & Glenda Tilden	Montana State University

These parcels are currently leased as cabin sites and produce below average incomes for residential leases statewide.

#### Background

Preliminary Land Board approval was granted in December of 2022 (Approved 4-1).

#### **Cultural/Paleontological Resources**

A Class I level of cultural resource inventory was conducted for these proposed sales. cabin sites typically contain numerous structures and the ground surfaces within most cabin sites have been variously disturbed over the course of many years of occupation and development. These sales will have no effect to state-owned heritage properties.

#### **Access/Recreational Use**

As part of the cabin site sale process, the State will convey any access that it has and can be conveyed to the purchaser of the cabin or home site property. Current cabin/home site access is limited to the lessee and does not provide access or recreational use to the general public. State lands classified as cabin or home sites are closed to general recreational use by the public in accordance with ARM 36.25.150(1)(a). Therefore, the State is not selling land under the cabin site sale program that the public is permitted to use for recreation. Rather, the funds generated by these sales will go towards purchasing new lands that will have dedicated public access and recreational opportunities.

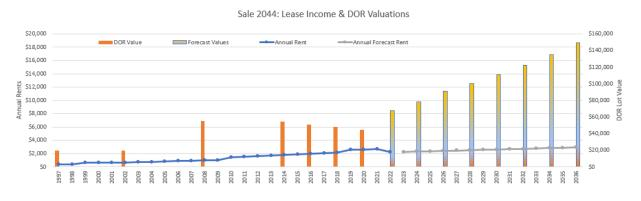
#### **Economic Analysis**

Short term – The average rate of return on these sale parcels is shown in Figure 1. The parcels will continue to receive these returns if they remain in state ownership. The income rates of return will likely grow smaller over the next 20 years, as average annual value appreciation is greater than the annual rent increase, as shown in Figures 2 through 5 below.

Figure 1: Rates of Return at Current Appraised Values

Sale Rate of	
No.	Return
2044	2.37%
2045	2.44%
2047	2.317%
2048	2.865%

Figure 2: Sale 2044 - Review of Past Income & Values; Forecast Income & Values

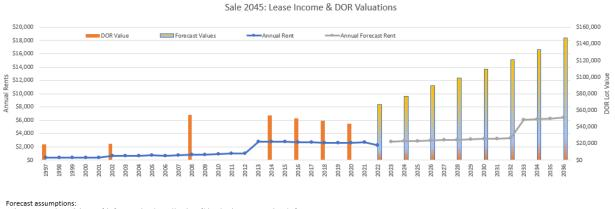


Forecast assumptions:

1. the average annual appreciation rate of the future DOR lot value used here is 4.71%, based on the FHFA House Price Index for Montana, 2000 - 2020.

2. lease contract terms provide for a 2% annual rent increase on the current contract template, starting from a base rent of 5% of the most recent DOR valuation.

Figure 3: Sale 2045 - Review of Past Income & Values; Forecast Income & Values



FORECASK ASSUMIDICIONS.

1. the average annual appreciation rate of the future DOR lot value used here is 4.71%, based on the FHFA House Price Index for Montana, 2000 - 2020.

2. lease contract terms provide for a 2% annual rent increase on the current contract template, starting from a base rent of 5% of the most recent DOR valuation.

Figure 4: Sale 2047 - Review of Past Income & Values; Forecast Income & Values

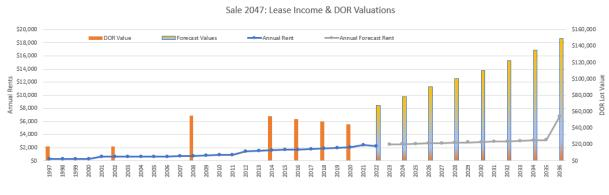
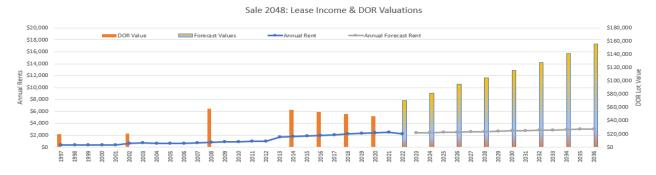


Figure 5: Sale 2048 - Review of Past Income & Values; Forecast Income & Values



Forecast assumptions:

1. the average annual appreciation rate of the future DOR lot value used here is 4.71%, based on the FHFA House Price Index for Montana, 2000 - 2020.

2. lease contract temps provide for a 2% annual rent increase on the current contract template, starting from a base rent of 5% of the most recent DOR valuation.

Long term – The funds from the sale of these parcels will be combined with other sale funds to purchase replacement lands through DNRC's Land Banking program. Lands purchased are required to have an equal or greater rate of return than the combined lands that generated the sale funds used for the purchase. To date, the average annual rate of return on acquisitions has been 3.33% on acquisitions with income generated from annual lease payments. However, the rates of return on land acquired more recently have been higher, ranging from 3.58% on acquisitions purchased within the last five years to 3.89% for lands acquired within the last ten years. Figure 6 shows hypothetical lot values derived from the 3-year average net revenue of the current lease, at a sample range of income rates of return that could be anticipated when the sale proceeds are used for a land banking acquisition.

Figure 6: Lot Values derived from 3-year Average Net Income at Sample Rate of Return

Sale Number		Rate of Return at Current Appraised Value for Land	Average Rate of Return on all Land Banking Acquisitions	Average Rate of Return on Land Banking Acquisitions within the last 5 years	Average Rate of Return on Land Banking Acquisitions within the last 10 years
	Income Rate of Return	Varied	3.33%	3.58%	3.89%
2044	Derived Lot Value	\$73,000	\$51,945	\$48,318	\$44,467
2045	Derived Lot Value	\$76,000	\$55,679	\$51,791	\$47,633
2047	Derived Lot Value	\$59,000	\$41,053	\$38,186	\$35,143
2048	Derived Lot Value	\$59,000	\$50,761	\$47,216	\$43,453

#### **Appraised Values of Land and Improvements**

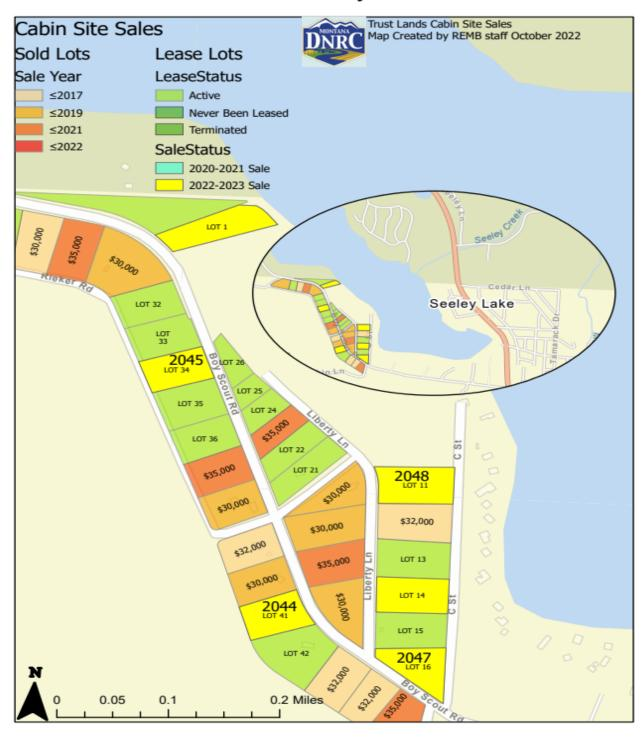
The appraisal of this cabin site was prepared by Montana General Certified Appraiser Elliott M. Clark, MAI of Clark Real Estate Appraisal of Seeley Lake, Montana.

Sale No. Appraised Land Value		Appraised Improvements Value		
2044	\$73,000	\$166,000		
2045	\$76,000	\$231,000		
2047	\$59,000	\$50,000		
2048	\$59,000	\$88,000		

#### **DNRC Recommendation**

The DNRC recommends that the Land Board set the minimum bid for these cabin sites at the appraised land values and the maximum value of compensation for the improvements shown above.

### Sales 2044, 2045, 2047, 2048, Missoula County



LAND BANKING

Preliminary Approval for Sale

0923-3 Land Banking Parcel: Preliminary Approval for Sale

**Location: Yellowstone County** 

**Trust Benefits: Common Schools** 

Trust Revenue: Appraisal to be completed after preliminary approval.

#### **Item Summary**

The Department of Natural Resources and Conservation (DNRC) is requesting preliminary approval to sell Skyview Ridge Subdivision in Yellowstone County.

Sale #	# of Acres	Legal	Nominator	Trust
387	268 <u>+</u>	Skyview Ridge	DNRC	Common
	_	Subdivision,		Schools
		Section 20, T1N-		
		R26E		

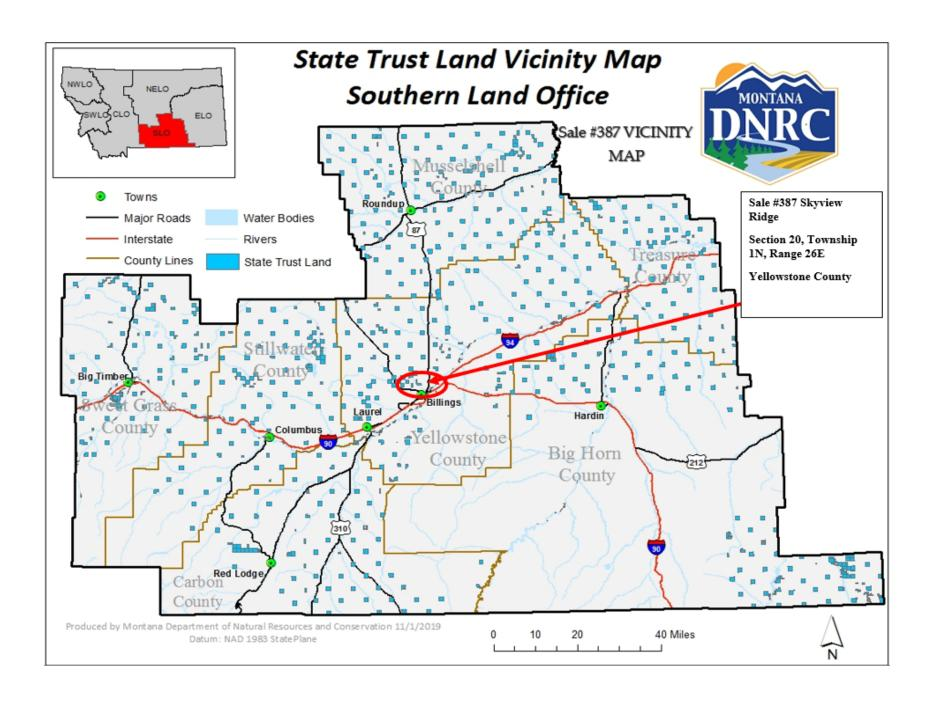
The parcel is bordered on three sides by mixed-use development, including residences, parks, schools, and businesses. The parcel has been annexed into the City of Billings, and has been rezoned to single-family residential, multiple family residential, and commercial zoning. In addition, subdivision approval has been obtained on the eastern portion of the property containing approximately 65 acres, which includes six commercial lots, five multi-family lots and six single-family lots. The remainder of the Skyview Ridge Subdivision property includes additional acreage for residential development.

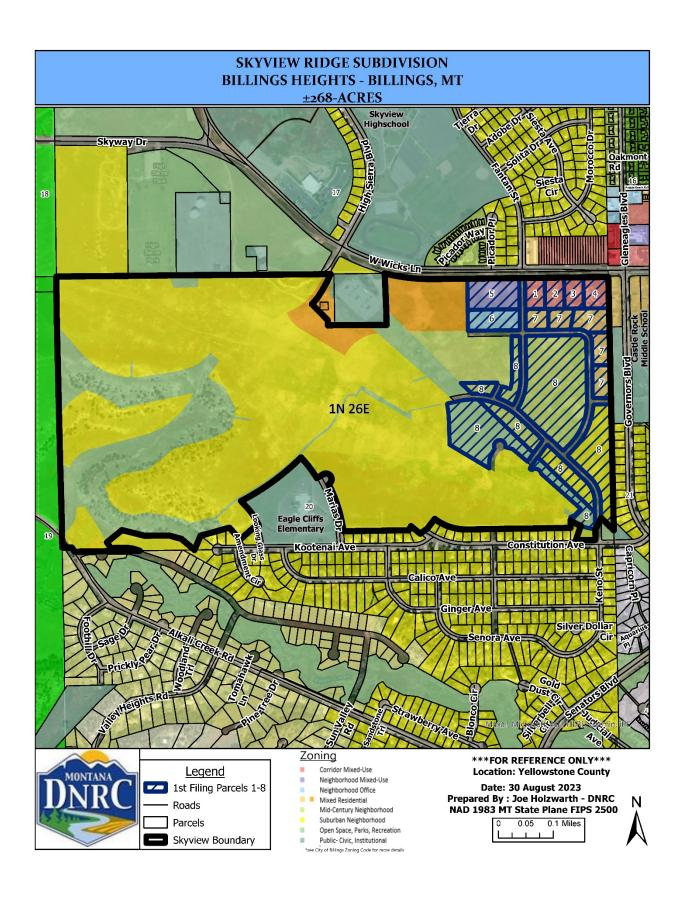
The property received preliminary approval for sale from the Land Board in April of 2010, but public auctions between 2015 and 2017 were unsuccessful. Between 2018 and 2023, the DNRC opened four requests for proposals (RFPs) for commercial lease on the Skyview Ridge Subdivision for mixed-use commercial and residential. The most recent RFP process resulted in one responsive proponent for a small three-acre commercial use that is currently under review. In addition, further interest in sale of residentially zoned lots was generated because of the most recent RFP process. With renewed market interest in residential development in the Billings area, DNRC plans to reactivate this sale project. The proposed first phase would be to offer for sale approximately 25 acres of Skyview Ridge Subdivision, 1st Filing, for residential purposes. The remainder of the residentially zoned property could be sold as market demand allows.

In consideration of the best long-term financial interests of the trust beneficiaries, commercial leasing opportunities will continue to be considered for the Skyview Ridge Subdivision. This action item does not preclude the DNRC from pursuing commercial leasing, per 77-1-901, MCA.

#### **DNRC Recommendation**

The DNRC recommends the Land Board grant preliminary approval to sell this parcel.





### LAND USE LICENSE

0923-4 Land Use License

**Location: Big Horn County** 

Trust Benefits: Public Land Trust - Navigable Rivers

Trust Revenue: \$150.00

#### **Item Table of Contents**

Applicant	Land Use License Purpose	Term	Page(s)
Bighorn River Alliance c/o James	Re-establish side channel	1 year	26-27
Chalmers	connectivity with the Bighorn River		
	to improve riverine habitat by		
	excavating gravel and cobble		
	deposits. Removal of this material		
	will allow side channels to stay		
	connected to the river during low		
	flow periods.		

## NAVIGABLE WATER LAND USE LICENSE September 18, 2023

Applicant: Bighorn River Alliance

c/o James Chalmers 1371 Rimtop Drive Billings, MT 59105

License No.: LUL 309-2400006

Purpose: Excavate gravel and cobble plugs that have deposited within the

riverbed and the head of side channels within the Bighorn River.

Acreage: 1.0 Compensation: \$150.00

Legal Description: Parts of T5S R31E, T5S R32E, T4S R32E, T3S R32E, & T1N R33E

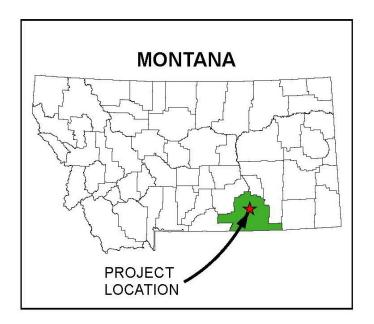
Trust Beneficiary: Public Land Trust – Navigable Waterways

#### **Item Summary**

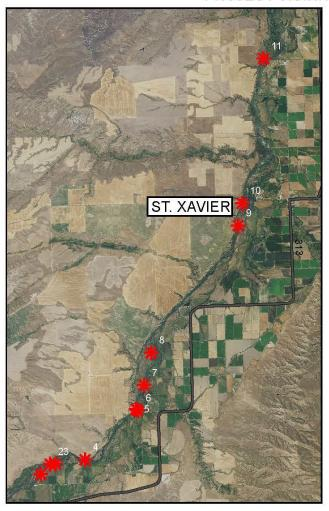
The purpose of this license is to re-establish side channel connectivity by excavating gravel and cobble plugs that have deposited within the riverbed and the head of side channels within the Bighorn River. Removal of this material will allow side channels to stay connected to the river during low flow periods as part of a restoration project. Gravel and cobble will be placed to create a more effective entrance angle to the side channels. Excavated material will be placed to create a series of alternating point bars, which are intended to narrow the low flow channels and improve sediment transport. This will be a one-year license. Pursuant to ARM 36.25.1102(3), a land use license for this purpose is subject to final land board approval.

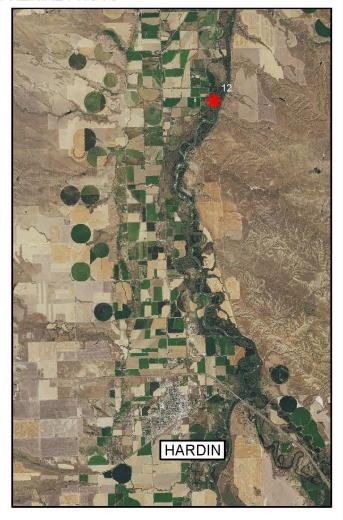
#### **DNRC Recommendation**

The DNRC recommends approval of the license for Bighorn River Alliance.



PROJECT VICINITY AERIAL PHOTO





### **EASEMENTS**

0923-5 Easements

**Location: Flathead and Missoula Counties** 

Trust Benefits: Common Schools and Public Land Trust – Navigable Rivers

Trust Revenue: Common Schools = \$4,508.00

Public Land Trust – Navigable Rivers = \$479.00

#### **Item Table of Contents**

Applicant	Right-of-Way Purpose	Term	Page(s)
Bonnie Farnum	Private Access Road	Permanent	32-33
InterBel Telephone Cooperative, Inc.	Buried Fiber Optic Cable	Permanent	34-35

#### APPLICANTS AND RIGHTS OF WAY INFORMATION

Applicant: Bonnie Farnum

PO Box 442

Bonner, MT 59823

Application No.: 19145 (Amended)

R/W Purpose: a private access road to two (2) single-family residences and

associated outbuildings and to conduct normal farming, ranching

and timber management operations

Lessee Agreement: N/A (Unleased)

Acreage: 4.57

Compensation: \$4,508.00

Legal Description: 30-foot strip through NE4NW4, W2NE4, NE4NE4, Sec. 36,

Twp. 14N, Rge. 17W, Missoula County

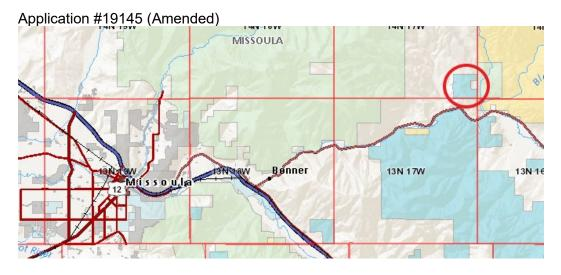
Trust Beneficiary: Common Schools

#### **Item Summary**

Bonnie Farnum is requesting an amendment to her existing historic private access road easement for relocation purposes and to allow for a 2<sup>nd</sup> residence on her private land. The existing route on private land was not under a legal easement and the private landowner offered a legal easement on a different road that is less impactful to his property. This relocation intersects with a different existing road on State Land that also provides direct access to Ms. Farnum but will need some slight reconstruction. The Department has analyzed the impacts and determined them to be minimal. This private easement provides for access to two residential units; thus Ms. Farnum has requested similar rights through the amendment. A portion of the compensation for the amendment of this easement includes a charge equal to 1% of the market value of a similar sized property for the 2<sup>nd</sup> residential unit per the Access Road Policy. The affected State Land has existing legal access easements for both roads on the private landowners through a reciprocal access agreement with the prior landowner.

#### **DNRC** Recommendation

The DNRC recommends approval of the application of Bonnie Farnum.





#### APPLICANTS AND RIGHTS OF WAY INFORMATION

Applicant: InterBel Telephone Cooperative, Inc.

PO Box 648

Eureka, MT 59917

Application No.: 19563

R/W Purpose: a buried fiber optic cable

Lessee Agreement: N/A (Nav. River)

Acreage: 0.02 Compensation: \$479.00

Legal Description: 20-foot strip across the Stillwater River in SE4NW4, Sec. 35,

Twp. 30N, Rge. 22W, Flathead County

Trust Beneficiary: Public Land Trust – Navigable River

#### Item Summary

InterBel Telephone Cooperative, Inc. is requesting an easement to install a buried fiber optic telecommunications cable across the Stillwater River. The line will provide reliable telephone and broadband services to unserved and underserved properties in the Flathead West Valley area. The proposed route is the most direct route between terminus locations.

#### **DNRC** Recommendation

The DNRC recommends approval of the application of InterBel Telephone Cooperative, Inc.

